MAP



GAC

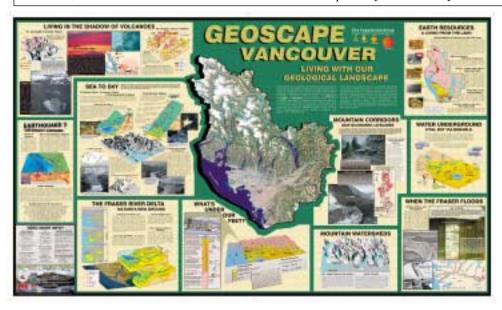
Internal Newsletter of the Multinational Andean Project: Geoscience for Andean Communities

http://www.pma-map.com/gac/

Vancouver, Canada, October 1st, 2001

An Update of Internal Project News

Vol 1 - No. 2



Geoscape Map Series

The Geoscape map series is an example of a type of product that the MAP:GAC project might produce. This series of maps provides an understanding of geoscience issues and promotes wise land use: protecting vital resources, avoiding hazards, and reducing the risk of hazards that cannot be avoided. It is here that geologists, geographers, and engineers can come together and make their contribution to the community. The liveability of an area will, in part, depend on how well we incorporate geological knowledge into our land-use decisions.

MAP:GAC Project Design Phase

Due to unforseen logistical obstacles the visits of the Canadian MAP:GAC Project Development Team (PDT) (Dr. Catherine Hickson, Dr. Mark Stasiuk, Mr. Mike Ellerbeck) have been postponed. Please review the calendar "MAP:GAC: Revised Project Development Schedule" on page two to see the new itinerary. Please note that during the Project Design Phase, costs related to travel, lodging, per diems of the PDT will be covered by CIDA. Also, for participants attending the first and second meetings (November in Uruguay, and February in Chile), each country is reponsible for the costs of travel, lodging, and per diems of its respective representatives. These costs cannot be covered by the project.

In order to maximize the effectiveness of the first two

MAP:GAC meetings it is recommended that each country send at least two representatives: One should be a senior official of the Geological Survey (ie. Vice Minister, Director, Sub-Director), and the other should be a senior scientist of the Geological Survey (preferably someone involved in Geological Hazard work) who may become the Project Leader or Coordinator.

Information Required from the Countries

We have received answers from all countries to the questionnaire that appeared in our July newsletter. This questionnaire is indispensable in the preparation of the Project Design Report and Work Plan that will be submitted to CIDA.

First MAP:GAC Teleconference

The first MAP:GAC teleconference took place on September 20th, 2001 (despite phone line troubles early on in the call) with project representatives from Argentina, Bolivia, Colombia,

Chile, Peru and Venezuela. It was not possible to link to Ecuador so they were called afterwards and brought up to date on the outcome of the conference call. This first meeting took place to communicate to the project members:


- Project Status: CIDA approval of the concept paper and project design stage.
- First Meeting: Friday, November 16th, 2001, during the XI Latinoamerican Geological Congress in Montevideo, Uruguay.
- **Second Meeting:** First week of February 2002 in Santiago, Chile.
- MOU: Signing of Memorandum of Understanding between the country and Canada during the CAMMA ("Conferencia Anual de Ministerios de Minería de las Americas") meeting in Santo Domingo, Dominican Republic.
- Country visits: Dr. Catherine Hickson, Dr. Mark Stasiuk and Mr. Mike Ellerbeck will visit each member country for 3 to 5 days starting in October thru January 2002 (see calendar).
- Seminar: Hickson stated that Chile will conduct a Seminar in October called: Early Warning: Model for the New Millennium for Disaster Prevention. For more information please contact Dr. Alberto Maturana at: amaturan@entelchile.net

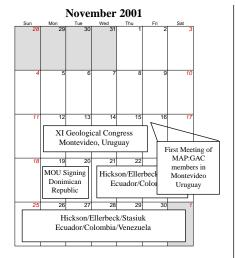
Agenda Items for Uruguay Meetings


The following Agenda items have been proposed for the first MAP:GAC meeting to take place in parallel with the XI Latin American Geological Congress in Montevideo Uruguay from the 12th to the 16th of November, 2001:

- Inroduction
- Country Work Plans
- Proposal Process
- Time Line
- Country Obligations
- Budgets

MAP:GAC Revised Project Development Schedule







MAP:GAC Contacts and

Dr. Eduardo Zappettini, National Coordinator Lic. Omar Lapido, Geological risks

Lic. José Mendía, Project Leader

Members

ARGENTINA

SEGEMAR Julio A. Roca 651, Piso 10 Buenos Aires Argentina Tel. (54-11) 4349-3131

BOLIVIA

Ing. Marcelo Claure, National Director Ing. Carlos Riera Kilibarda, Project Leader Ing. Miguel Blacutt Gonzales, Project Coordinator

SERGEOMIN

Federico Zuazo #1673 La Paz Bolivia Tel. (591-2) 322022

CHILE

Ing. Ricardo Troncoso San Martín, National Director Dr. José Frutos Jara, National Subdirector Geo. José Antonio Naranjo, Project leader Geo. José Luis Antinao, Project Coordinator

SERNAGEOMIN

Av. Sta. María 0104, Casilla 10465 Santiago Chile Tel. (56-2) 737-5050

COLOMBIA

Dr. Fernando Muñoz Carmona, Project Leader

Ing. María Luisa Bermudez, Project Contact Ing. Fernando Ramírez, Project Contact Ing. Marta Lucía Calvache, Project Contact

INGEOMINAS

Diagonal 53 N# 34-53 Bogota Colombia Tel. (58-1) 220-0107

ECUADOR

Dr. Jaime Jarrín J., National Director Ing. Juan Sosa, Project Coordinator Ing. Aracely Lima, Project Contact

Ministerio de Energía y Minas

Baquedano 222 y reina Victoria Ed. Araucaria, piso 2 Quito Ecuador Tel. (5932) 540-279

PERU

Ing. Romulo Mucho Mamani, President of INGEMMET Ing. Hugo Rivera Mantilla, Executive Director Ing. Antonio Guzman Martínez, Project Leader

INGEMMET Av. Canada #1470 San Borja, AP889 Lima Perú Tel. (511) 224-2963

VENEZUELA

Dr. Zonia Osorio de Fernández, President

INGEOMIN

Avenida Lecuna, Parque Central Torre Oeste, Piso 8 Caracas Venezuela Tel (58-2) 507-5246



Proposed New Project Logo

A slight change to the MAP project logo will reflect the new project members. The map areas representing Colombia, Ecuador

and Venezuela has been filled in pink, yellow and orange respectively. Any comments or suggestions please email Otto Krauth at: okrauth@nrcan.gc.ca

For further MAP:GAC information please consult the project Web page at:

http://www.pma-map.com/gac/

Newsletter produced by MAP administrative staff:

- Mike Ellerbeck
- Mark Stasiuk
- Otto Krauth

and supervised by MAP Project Manager Dr. Catherine Hickson

GSC Vancouver #101 - 605 Robson Street Vancouver, BC, Canada V6B 5J3

Tel: (604) 666-0183 Fax: (604) 666-7507 Email: map@pma-map.com

Natural Resources Canada Ressources naturelles Canada